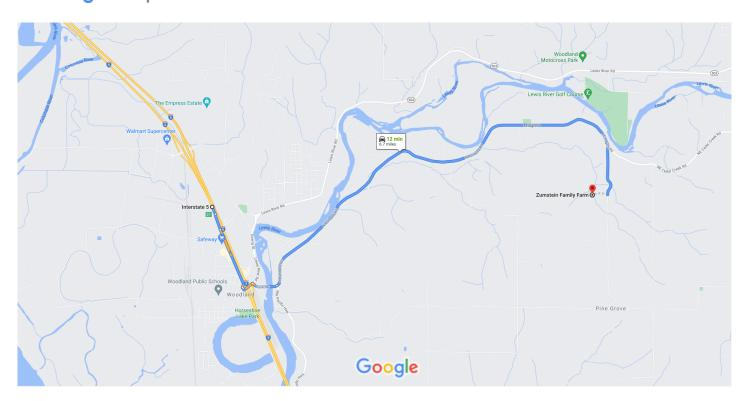
# Google Maps I-5, Woodland, WA 98674 to Zumstein Family Farm

Drive 6.7 miles, 12 min



Map data ©2021 Google 2000 ft ⊾

I-5 Woodland, WA 98674

#### Take Exit 21 to Pacific Ave. Take exit 21 from I-5 S

			20 s (0.3 mi)	
1	1.	Head southeast on I-5 S	20 3 (0.0 1111)	
			463 ft	
7	2.	Take exit 21 toward WA-503 E/Woodland	t 21 toward WA-503 E/Woodland/Cougar	
			0.2 mi	

#### F

-ollo	w P	acific Ave to Lewis River Rd		
1	0	Continue onto Pacific Ave Pass by Valvoline Instant Oil Change (on the	- 3 min (0.7 mi) e right in	
4	4.	Turn left to stay on Pacific Ave	0.7 mi	
			69 ft	

### Follow NW Hayes Rd to NE 12th Ave in Clark County

4	5.	Turn left onto Lewis River Rd		
			- 0.1 r	mi

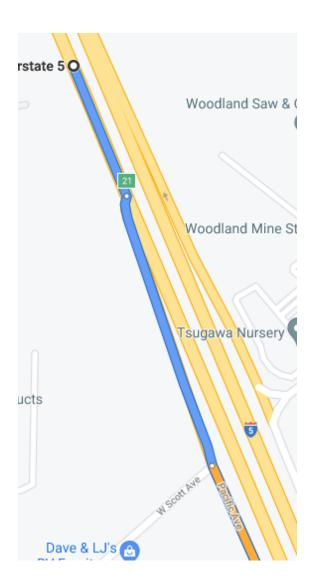
7 min (5.1 mi)

6.	Turn right onto E CC St	
7.	Continue onto Bridge 80	0.2 mi
8.	Continue onto NW Hayes Rd	417 ft 47 mi
9.	•	4.7 min (0.6 mi)
	7.	<ul> <li>6. Turn right onto E CC St</li> <li>7. Continue onto Bridge 80</li> <li>8. Continue onto NW Hayes Rd</li> <li>9. Turn right onto NE 12th Ave</li> </ul>

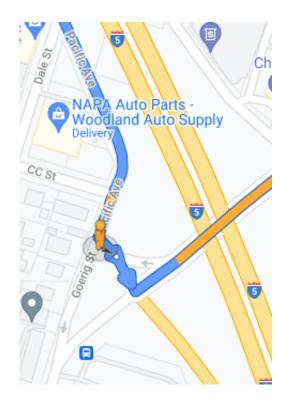
## **Zumstein Family Farm**

41316 NE 12th Ave, Woodland, WA 98674

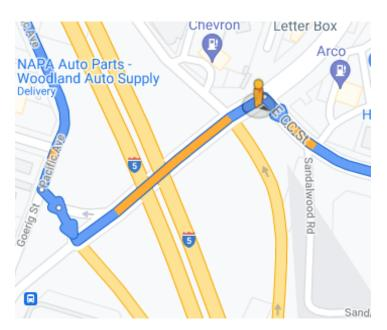
These directions are for planning purposes only. You may find that construction projects, traffic, weather, or other events may cause conditions to differ from the map results, and you should plan your route accordingly. You must obey all signs or notices regarding your route.



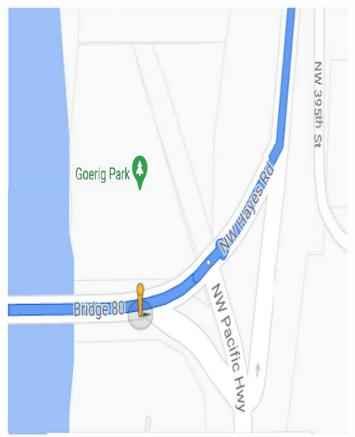





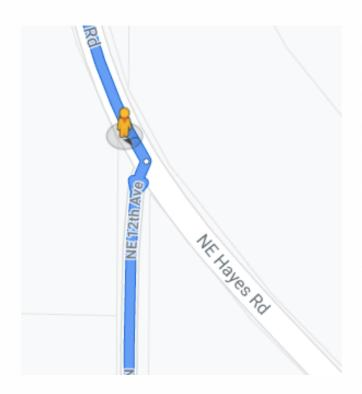
















Keep driving on NE 12th Ave. You will pass the house with the sign for the Zumstein farm. keep going until you see a sign for WCWA tactical. You will pull into the driveway on the right.

